NELSON CITY COUNCIL

Nelson Resource Management Plan

Proposed Plan Change 22 Heritage Trees

Proposed Plan Amendments

Notification Date 25 September 2010

Submissions Close 5pm Friday 3 December 2010



1.0 Introduction (not part of the Plan Change)

1.1 Background and development

Periodically the Nelson City Council carries out a plan change to the Nelson Resource Management Plan (NRMP) in order to add new protected trees to Appendix 2 of the NRMP.

In the case of proposed Plan Change 22 the process was initiated by members of the public requesting the listing of specific trees, after which an assessment was carried out by council's Horticultural Supervisor where the trees were assigned a score. This score indicates which protection category the tree would belong to (Heritage, Landscape or Local).

1.2 Description of the proposed Plan Change

The Plan Change proposes to add 24 additional Heritage, Landscape and Local trees to the NRMP.

The text is proposed to be amended by adding the new trees listed in Part 2.1 of this report to Appendix 2 'Heritage Trees' (Volume 3) of the NRMP.

The proposed changes to the planning maps (Volume 4) are the inclusion of green "Heritage and Landscape Tree" symbols in the locations of the new heritage and landscape trees in the left-hand maps (local trees are not shown in the planning maps). This affects left-hand planning maps 1, 3, 10, 14, 15, 19, 20, 27 and 39.

1.3 Format of the proposed Plan Change provisions

The proposed changes to the NRMP text are the addition of new trees in Table 2.1 of Appendix 2; these new trees would be shown as new rows in this table. This document therefore only shows those provisions (rows) that are proposed to be added and does not show existing operative text.

Part 2.1 of this report shows the proposed trees (N.B. the column headed "Type" shows single trees as 'S' and groups as 'G'). Within this Plan Change:

- <u>'Underline</u>' text applies to proposed new provisions.
- *`Italic'* text applies to instructions.

The proposed changes to the planning maps (Volume 4) are shown in Figures 1, 2 and 3. These figures show the locations of the proposed new heritage and landscape trees (existing protected trees are not shown on these maps) and which planning maps are affected.

2.0 Proposed Plan Change 22: Proposed Amendments to the Nelson Resource Management Plan (Statutory Provisions)

2.1 Amendments to Volume 3 (Appendices)

Add the following protected trees to Table 2.1 of Appendix 2 (Volume 3):

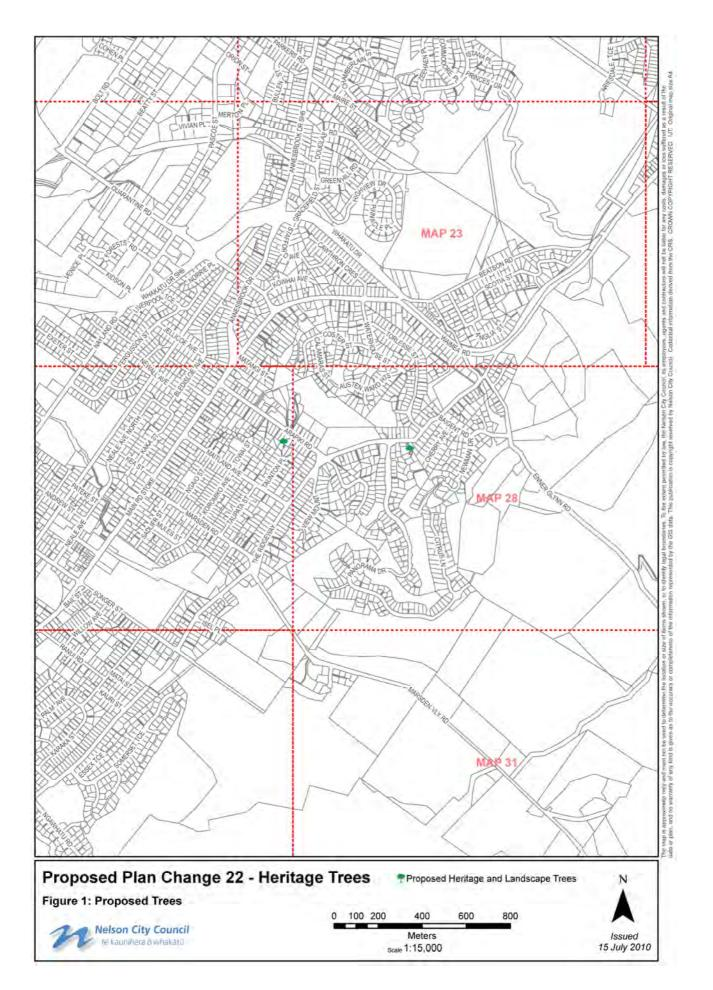
	Category	Street No.	Address	Location	Туре	Tree Name (Latin)	Tree name (common)	No. of trees
a)	<u>Heritage</u>	<u>42</u>	<u>Arapiki Rd</u>		<u>S</u>	Quercus robur	English Oak	<u>1</u>
b)	Landscape	<u>18</u>	Campbell St	Road reserve	<u>S</u>	Quercus robur	English Oak	1
c)	Landscape	<u>7</u>	<u>City Heights</u>		<u>S</u>	Quercus robur	English Oak	1
d)	<u>Heritage</u>	<u>31</u>	Cleveland Tce		<u>S</u>	<u>Alectryon</u> <u>excelsus</u>	<u>Titoki</u>	<u>1</u>
e)	<u>Heritage</u>	<u>31</u>	Cleveland Tce		<u>S</u>	<u>Podocarpus</u> <u>totara</u>	<u>Totara</u>	<u>1</u>
f)	<u>Heritage</u>	<u>277</u>	<u>Hampden St</u>		<u>s</u>	<u>Metrosideros</u> robusta	<u>Rata</u>	<u>1</u>
g)	Landscape		Harper St		<u>S</u>	Ulmus procera	English Elm	<u>1</u>
h)	Landscape	<u>180</u>	<u>Kawai St</u>		<u>S</u>	<u>Magnolia</u> grandiflora	<u>Evergreen</u> <u>Magnolia</u>	<u>1</u>
i)	<u>Heritage</u>	<u>30</u>	<u>Marybank Rd</u>		<u>G</u>	<u>Dacrycarpus</u> <u>dacrydioides</u>	<u>Kahikatea</u>	2
j)	<u>Heritage</u>	<u>16</u>	<u>Ngatitama St</u>		<u>S</u>	Quercus robur	English Oak	<u>1</u>
k)	Landscape	<u>1/138</u>	<u>Nile St</u>		<u>S</u>	<u>Quercus</u> palustris	<u>Pin Oak</u>	<u>1</u>
I)	<u>Local</u>	<u>142</u>	<u>Nile St</u>		<u>S</u>	<u>Liquidambar</u> <u>styraciflua</u>	Sweet Gum	<u>1</u>
m)	<u>Heritage</u>	<u>19</u>	Richmond Ave		<u>s</u>	<u>Liquidambar</u> styraciflua	Sweet Gum	<u>1</u>
n)	<u>Heritage</u>	<u>16</u>	<u>Riverside</u>		<u>S</u>	<u>Phoenix</u> canariensis	Phoenix Palm	<u>1</u>
0)	<u>Heritage</u>	<u>52</u>	Russell St		<u>S</u>	<u>Metrosideros</u> excelsa	<u>Pohutukawa</u>	<u>1</u>
p)	Landscape	<u>247</u>	Rutherford St		<u>S</u>	Acer negundo	Box Elder	<u>1</u>
q)	Landscape	<u>18</u>	<u>Sowman St</u>		<u>s</u>	<u>Magnolia</u> soulangiana	<u>Saucer</u> Magnolia	<u>1</u>
r)	Landscape	<u>166</u>	St Vincent St		<u>S</u>	Quercus robur	English Oak	<u>1</u>
s)	Landscape	<u>29</u>	Stanley Cres		<u>S</u>	<u>Metrosideros</u> <u>excelsa</u>	<u>Pohutukawa</u>	<u>1</u>
t)	<u>Local</u>	<u>39</u>	Stansell Ave		<u>S</u>	<u>Nothofagus</u> <u>solandri</u>	Black beech	<u>1</u>
u)	Landscape	<u>45</u>	The Ridgeway		<u>S</u>	<u>Erythrina</u> <u>crista-galli</u>	Coral Tree	<u>1</u>
v)	<u>Heritage</u>	<u>26</u>	Todd Bush Rd		<u>S</u>	Quercus robur	English Oak	<u>1</u>
w)	<u>Heritage</u>	<u>384</u>	<u>Trafalgar St</u> South		<u>S</u>	Podocarpus totara	<u>Totara</u>	<u>1</u>

2.2 Amendments to Volume 4 (Planning Maps)

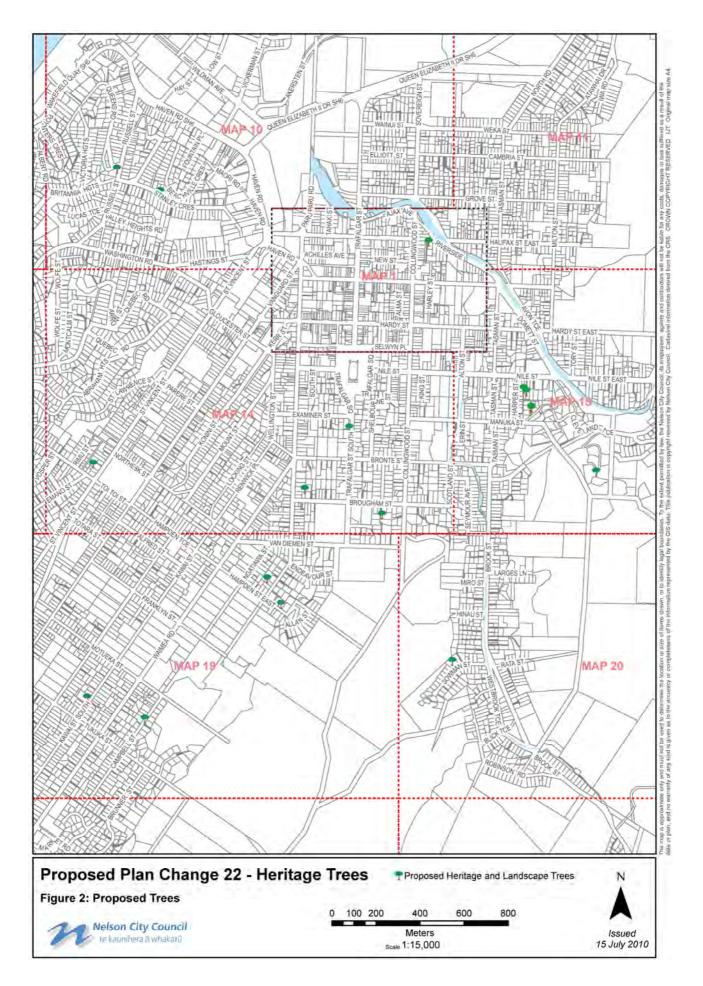
Add "Heritage and Landscape Tree" symbols to the planning maps for heritage and landscape trees listed in Part 2.1 of this report. Those maps affected are listed below with each change from Part 2.1 cross referenced for convenience.

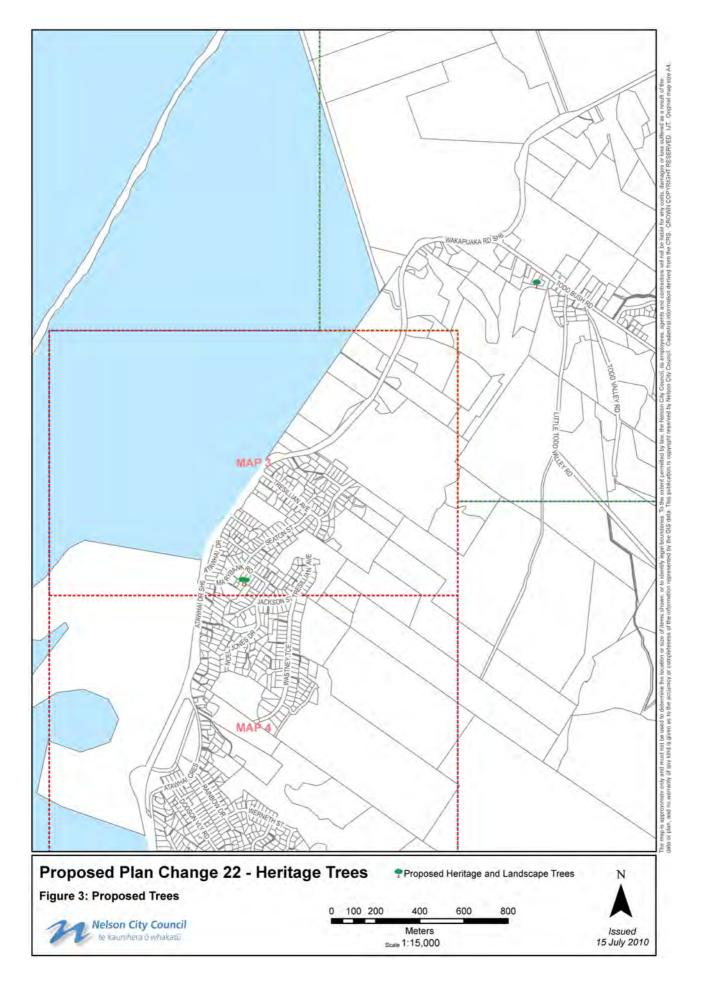
Left Hand Map	Address	Cross reference
1	16 Riverside	2.1.n)
3	30 Marybank Rd (2)	2.1.i)
10	16 Riverside	2.1.n)
	52 Russell St	2.1.0)
	29 Stanley Cres	2.1.s)
14	19 Richmond Ave	2.1.m)
	247 Rutherford	2.1.p)
	166 St Vincent St	2.1.r)
	384 Trafalgar St South	2.1.w)
15	7 City Heights	2.1.c)
	31 Cleveland Tce (2)	2.1.d) & e)
	Harper St	2.1.g)
	1 / 138 Nile St	2.1.k)
19	18 Campbell St	2.1.b)
	277 Hampden St	2.1.f)
	180 Kawai St	2.1.h)
	16 Ngatitama St	2.1.j)
20	18 Sowman St	2.1.q)
27	42 Arapiki Rd	2.1.a)
28	45 The Ridgeway	2.1.u)
39	26 Todd Bush Rd	2.1.v)

Proposed changes to the NRMP Planning Maps are shown in the following pages as Figures 1, 2 and 3.



Nelson Resource Management Plan Proposed Plan Change 22 (Heritage Trees) 943218





Nelson Resource Management Plan Proposed Plan Change 22 (Heritage Trees) 943218